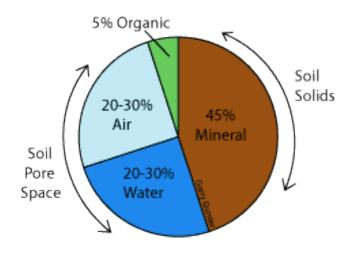
- Objectives
  - To gain a general understanding of:
    - 5 state factors and how they influence soil development
    - General types of soils & their defining characteristics
    - Soil physical, chemical, and biological properties

Additional Readings:

Coleman, D.C. *et al.* 2004. Fundamentals of Soil Ecology.
 Hillel, D. 2004. Introduction to Environmental Soil Physics.

- Why should we talk about geology and soils in a class on ecosystem ecology?
  - Within a given climatic regime, soil properties are the major control over ecosystem distribution and processes
  - Source of 2 of the 3 major plant resources ( $H_2O$  & nutrients)
  - Provide a physical support system (i.e., rooting medium) for plants, and habitat for soil micro-, meso- and macroorganisms
  - Soil physical/chemical/biological properties influence ecosystems which, in turn, influence soil physical/chemical/biological properties
  - Intersection of bio, geo, and chemistry (i.e., biogeochemistry) occurs largely in soil
    - All in a very thin film over Earth's surface

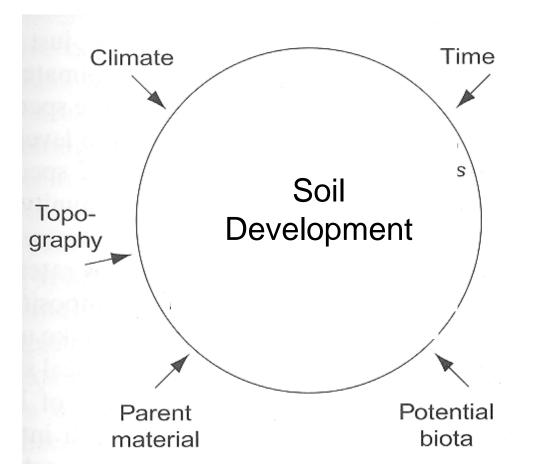
- What is soil composed of?
  - Roughly 15-35% H<sub>2</sub>O and 15-35% air (30-70% pore space)
  - ~45-50% minerals
  - 1-5% OM Soil Composition by Volume



- Where does the mineral component of soils come from?

- Weathering (parent rocks/minerals → more stable forms)
  - <u>Physical</u>: disintegration of parent material into smaller and smaller particles (no chemical change)
    - Important for soil structure
    - Increases the surface area : volume ratio
  - <u>Chemical</u>: minerals in parent material and soils react with acidic and oxidizing agents to change chemical form
    - Primary minerals (feldspars, micas) → secondary minerals (silicate clays) → other secondary minerals
    - Important source of nutrients (P, K, Ca, Mg; but <u>not</u> N)

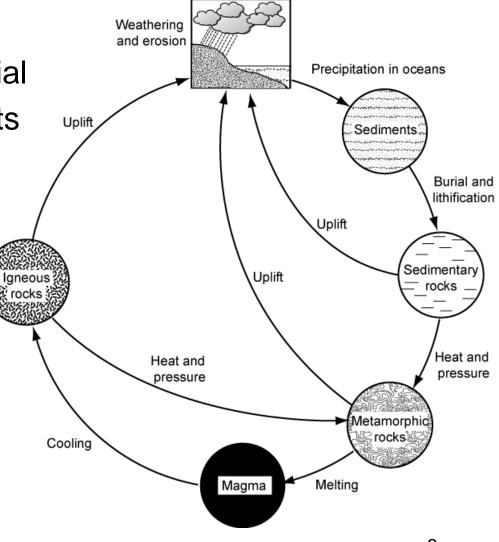
#### **State Factors**



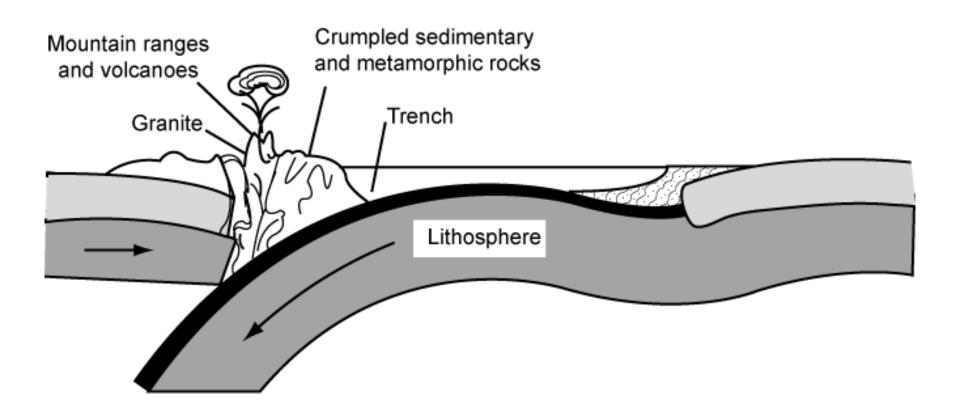
Soil formation = { (development, deposition, erosion)

#### Parent material – The Rock Cycle

- Rock Cycle: Formation & weathering of parent material
- Important source of nutrients
- Lithosphere cycles every 100-200 million years




#### Parent material – Plate tectonics



## Climate

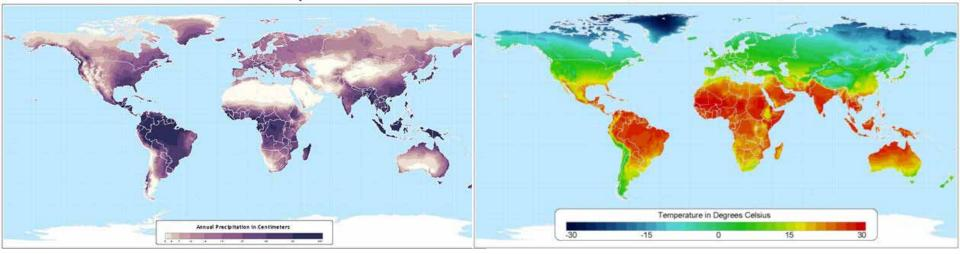
- Physical weathering (Direct)
  - Leaching and erosion
  - Expansion/contraction (wet/dry & freeze/thaw)
  - Abrasion (wind, ice, water)
- Chemical weathering rates (Indirect)
  - Process rates
- Biological activity (Indirect)
  Productivity, decomposition, nutrient cycling

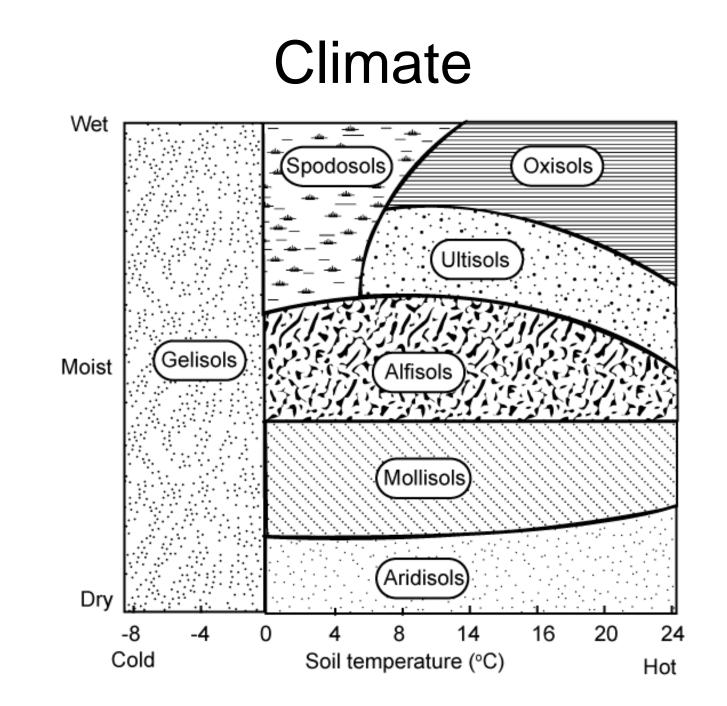
#### Climate



#### Annual Total Precipitation

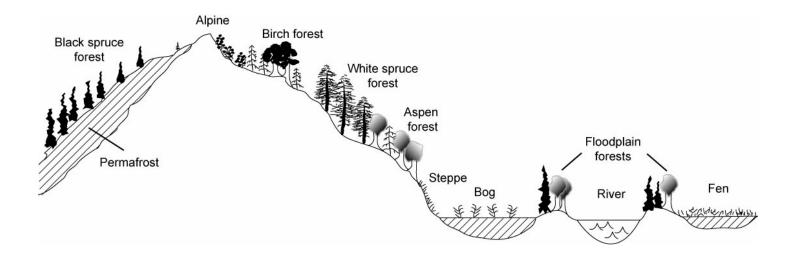
#### Average Annual Temperature





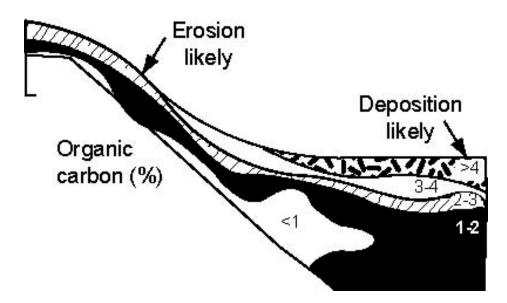
## Topography

- Topography influences soil formation through 2 main processes
  - 1. Climate effects
    - Solar radiation → differences in temperature and moisture → differences in weathering rates & chemical processes



## Topography

- Topography influences soil formation through 2 main processes
  - 2. Differential transport of fine soil particles via erosion and deposition



### Potential biota

- Physical weathering (plant roots)
- Chemical weathering (carbonic acid)  $- H_2O + CO_2 \leftrightarrow H^+ + HCO_3^- \leftrightarrow H_2CO_3$
- Primary production  $\rightarrow$  organic matter quantity and quality
  - OM is an important component of soils
    - Distributed through soil profile by biological (roots, microand macrofauna) and physical (leaching) forces
  - OM  $\rightarrow$  organic acid  $\rightarrow$  chemical weathering
- Geologic pumps
  - Redistribute bio-essential elements to surface soils

#### Time

- Weathering preferentially removes Si, Ca, Na, Mg, and enriches Fe and Al
  - Susceptibility to weathering:  $CI > SO_4 > Na > Ca > Mg > K > Si > Fe > AI$
- Biota enrich soils in C, O, H, N

Constituent	Percentage composition		
Si	28.8		
Al	7.96		
Fe	4.32		
Ca	3.85		
Na	2.36		
Mg	2.20		
K	2.14		
Ti	0.40		
Р	0.076		
Mn	0.072		
S	0.070		

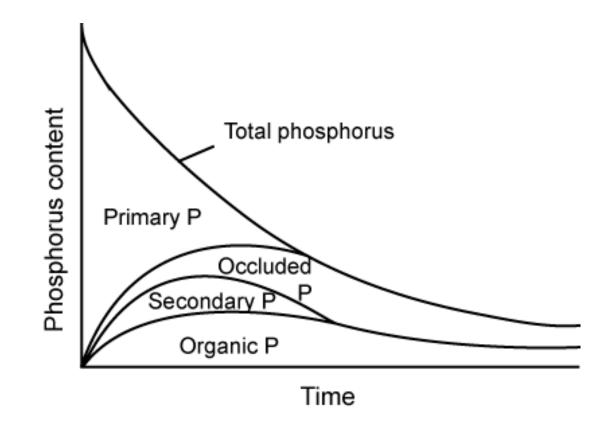
**Table 4.1** Approximate Mean Composition of<br/>the Earth's Continental Crust<sup>a</sup>

Schlesinger (1997)

<sup>a</sup> Data from Wedepohl (1995).

#### Time

• Most soil processes occur slowly, and time interacts with other state factors



Walker and Syers (1976)

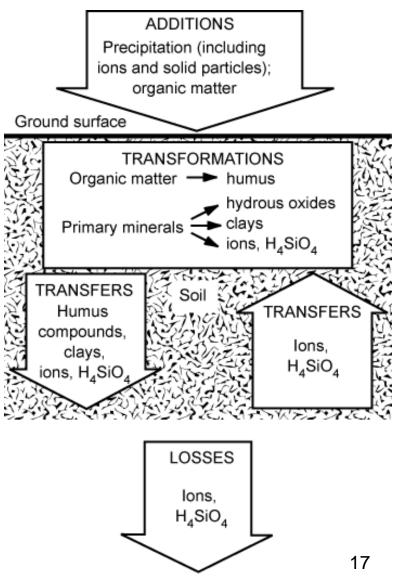
### Human Activities

- Are humans a 6<sup>th</sup> state variable?
- Direct impacts
  - Nutrient and sediment inputs, irrigation, land use change (modification of biota), acceleration of erosion and deposition, reductions in SOM (e.g., ag fields), etc.
- Indirect
  - Changes in atmospheric composition (climate), and alteration of microenvironment

## Soil profile development

•Soil properties are the result of a dynamic balance in continual flux determined by:

- 1. Additions to and losses from soil
- 2. Transformations and transfers within soil



#### Additions to soils

- Inputs from outside ecosystem
  - Atmospheric inputs: Precipitation, dust
  - Horizontal inputs: Floods, deposition
- Inputs from within ecosystem
  - Weathering of parent material
  - Organic matter
    - Primary production
    - Litterfall and root turnover

#### Soil losses

- 1. Leaching (driven by movement of  $H_20$ )
  - Monovalent cations (Na<sup>+</sup>, K<sup>+</sup>) and anions (Cl<sup>-</sup>, NO3<sup>-</sup>) lost most easily
- 2. Gaseous loss (driven by microbial activity and diffusion gradients)
  - Loss of organic matter as CO<sub>2</sub> and CH<sub>4</sub>, N trace gases, etc.
- 3. Erosion and mass wasting

#### **Transformations - Physical**

- Predominate in severe environments
- Cracks (e.g., roots) or abrasion (e.g., glaciers)
- No chemical change
- Produces coarse textured soils
- Importance lies in creation of new surfaces for chemical weathering

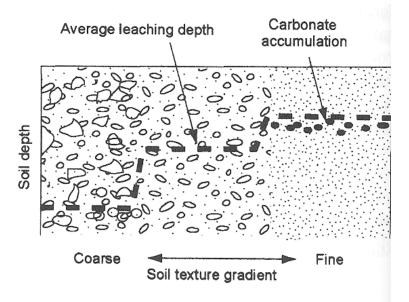
– Increases surface area : volume ratio

#### **Transformations - Chemical**

- Involves chemical change
  - Conversion from primary to secondary minerals
- Promoted by water and heat (i.e. climate)
- Varies with parent material
- Stimulated by acidity
  - What are main acids in soils?

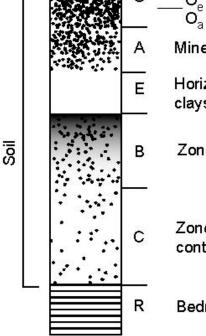
#### Soil transfers

- Vertical movement largely determines soil profiles
  - Downward leaching driven by water
  - Upward capillary rise (e.g., salinization)
  - Distribution of plant roots; plants as geochemical pumps
  - Soil mixing by animals



## **Typical Soil Profile**

•Driven by additions, transformations, transfers, accumulations, and losses



Organic, slightly decomposed Organic, moderately decomposed Organic, highly decomposed

Mineral, mixed with humus, dark colored

Horizon of maximum leaching of silicate clays, Fe, Al oxides, etc.

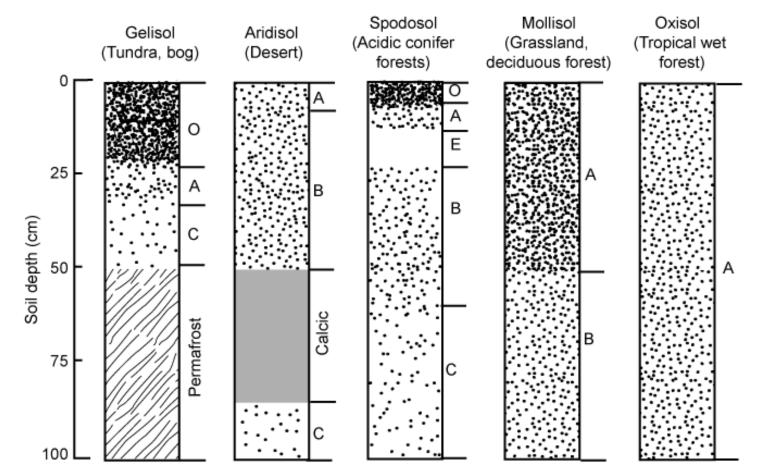
Zone of Fe and Al accumulation

Zone of least weathering and accumulation; contains unweathered parent material

Bedrock

## **Typical Soil Profile**

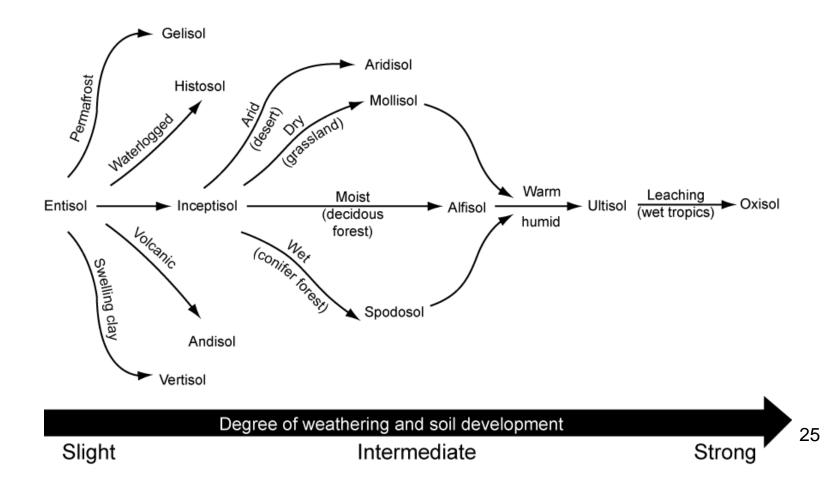
## •Presence/absence and degree of formation of profiles is used to classify soils into broad soil orders



24

#### Soil Orders

•Soil order is determined largely by degree of weathering



## U.S. Soil Orders

- •~40% of ice-free surface has minimal development
- 12% associate with very dry areas
- •<50% of soils responsible for vast majority of biological activity
- •What are the important soil orders in Hawaii, and why?

Area (% of Soil order ice-free land)		Major characteristics	Typical occurrence		
Rock and sand	14.1	Real (See ( Grade and ) - Marker site in the	<sup>1</sup> A solar Technol Representative Sciences		
Entisols	16.3	No well-developed horizons	Sand deposits, plowed fields		
Inceptisols	9.9	Weakly developed soils	Young or eroded soils		
Histosols	1.2	Highly organic; low oxygen	Peatland, bog		
Gelisol	8.6	Presence of permafrost	Tundra, boreal forest		
Andisols	0.7	From volcanic ejecta; moderately developed horizons	Recent volcanic areas		
Aridisols	12.1	Dry soils with little leaching	Arid areas		
Mollisols	6.9	Deep, dark-colored A horizon with >50% base saturation	Grasslands, some deciduous forests		
Vertisols	2.4	High content (>30%) of swelling clays; crack deeply when dry	Grassland with distinct wet and dry seasons		
Alfisols	9.7	Enough precipitation to leach clays into a B horizon; >50% base saturation	Moist forests; shrublands		
Spodosols	2.6	Sandy leached (E) horizon; acidic B horizon; surface organic accumulation	Cold, wet climates, usually beneath conifer forests		
Ultisols	8.5	Clay-rich B horizon, low base saturation	Wet tropical/subtropical climate; forest or savanna		
Oxisols	7.6	Highly leached horizon on old landforms	Hot, humid tropics beneath forests		

# HI Soil Orders

- •39% in andisols (volcanic ejecta)
- •26% in histosols (highly organic)
  - •Peatlands and bogs
  - Young substrate
- •10% in oxisols (highly weathered)

Area (% of Soil order ice-free land)		Major characteristics	Typical occurrence		
Rock and sand	14.1	Paral (Sector (Sector and Sector and Sector and	<sup>1</sup> A sole (plane aproxities) and general		
Entisols	16.3	No well-developed horizons	Sand deposits, plowed fields		
Inceptisols	9.9	Weakly developed soils	Young or eroded soils		
Histosols	1.2	Highly organic; low oxygen	Peatland, bog		
Gelisol	8.6	Presence of permafrost	Tundra, boreal forest		
Andisols	0.7	From volcanic ejecta; moderately developed horizons	Recent volcanic areas		
Aridisols	12.1	Dry soils with little leaching	Arid areas		
Mollisols	6.9	Deep, dark-colored A horizon with >50% base saturation	Grasslands, some deciduous forests		
Vertisols	2.4	High content (>30%) of swelling clays: crack deeply when dry	Grassland with distinct wet and dry seasons		
Alfisols	9.7	Enough precipitation to leach clays into a B horizon; >50% base saturation	Moist forests; shrublands		
Spodosols	2.6	Sandy leached (E) horizon; acidic B horizon; surface organic accumulation	Cold, wet climates, usually beneath conifer forests		
Ultisols	8.5	Clay-rich B horizon, low base saturation	Wet tropical/subtropical climate; forest or savanna		
Oxisols	7.6	Highly leached horizon on old landforms	Hot, humid tropics beneath forests		

Table 3.3 Names of the soil orders in the U.S. soil taxonomy and their characteristics and typical locations

Data from Miller and Donahue (1990) and Brady and Weil (2008)

UH-CTAHR		Soils of Hawai'i				SCM-20 — Sept. 200			
Table 1. The areas (in acres) of soil orders on the six main Hawaiian Islands.									
Soil order	Kaua'i	Oʻahu	Molokaʻi	Lāna'i	Maui	Hawai'i	Total		
Andisol	14,499	3794	5555	0	99,245 ª	695,381	818,474		
Aridisol	4,616	7431	1588	0	14,204	41,126	68,965		
Entisol	4,093	5438	4545	1247	8352	14,998	38.673		
Histosol	6095	172	0	0	5762	527,890	539,919		
Inceptisol	21,307	16,791	12,227	53	21,805	51,046	122,513		
Mollisol	24,867	38,466	8794	11,791	66,917	13,018	163.853		
Oxisol	76,638	83,079	27,941	16,703	12,156	0	216.517		
Spodosol	4105	0	1892	0	0	0	5997		
JItisol	14,381	45,861 <sup>b</sup>	6387	1129	21,854	0	89,612		
/ertisol	3,069	25,096	2283	3650	0	0	34,098		

\* This acreage of Andisols on Maui includes 45,836 acres mapped to a mixture of Andisols and Histosols and 12,351 acres mapped to a mixture

of Andisols and Spodosols.

<sup>b</sup> This acreage of Ultisols on O'ahu includes 13,442 acres mapped to a mixture of Ultisols and Inceptisols.



Volcanic ejecta 13-28% OM Low BD, High WHC Amorphous clay Developed horizons Very Fertile (but high P adsorbtion)

# HI Soil Orders



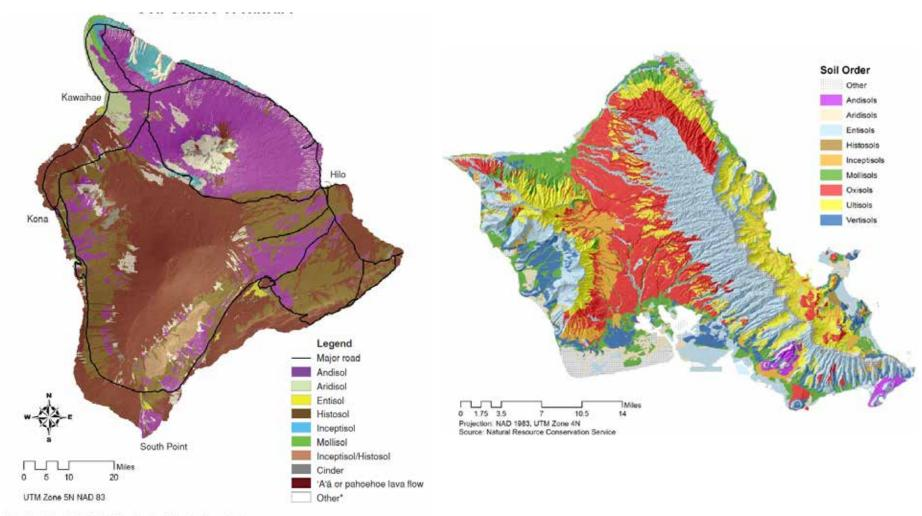
>50% OM Low BD, High WHC Prod > Decomp Atypical in Hawaii Little horizon dev. Fertile Oxisols



Highly weathered Very little OM Well drained Little horizon dev. Very infertile, but good physical prop. Common in tropics<sup>28</sup>

#### Young Island

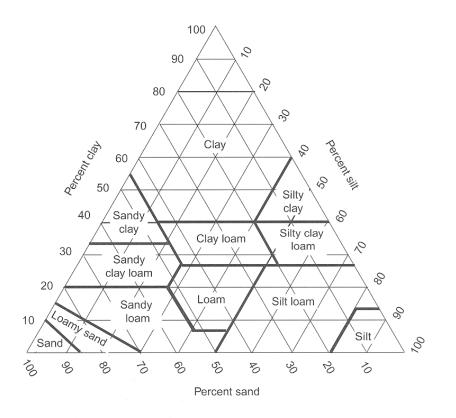
#### Old Island



"Beaches, fill land, alluvial land, broken land, rocky land, and stony land

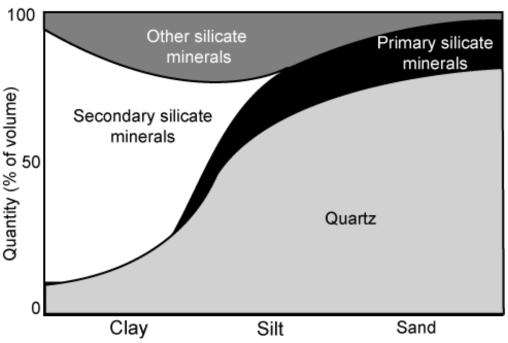
- Physical properties → availability and cycling of H<sub>2</sub>O and nutrients
  - Texture
  - Structure
  - Bulk density
  - Water-holding capacity

- Texture
  - -%sand, silt, and clay
    - Sand and silt mainly unweathered primary minerals
    - Clay mainly secondary minerals
  - Surface area / unit volume
    - Small particles  $\rightarrow$  high SA/V  $\rightarrow$  high WHC



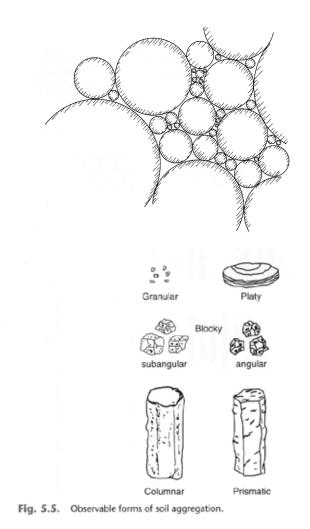
Clay: <0.002mm Silt : 0.002 – 0.05mm Sand: 0.05 – 2.0mm <sub>31</sub>

- Texture
  - What determines texture?
    - 5 state factors
      - Parent material is typically most important
      - Time and climate also very important
      - Ultimately a balance
        between soil development (parent material and climate), and deposition vs. erosion (topography)



#### • Soil structure

- Arrangement of soil particles
- Single-grained, massive, etc.
- "glued" by OM, roots, and microorganisms into soil aggregates
- Cracks and channels
  - Physical weathering
  - Biological activity



- Bulk density
  - Ratio of mass to total soil volume (solids + pores)
  - Mineral soils (1-2 g cm<sup>-3</sup>), organic soils 0.05-0.4 g cm<sup>-3</sup>
  - Fine texture < coarse textured</li>
  - Influences H<sub>2</sub>O filtration, nutrient content (% conc. X B.D.)
  - Influenced by: mineralogy, chemical composition, compaction, soil animals

- Water holding capacity (WHC)
  WHC = Field Capacity (FC) Permanent Wilting Point (PWP)
  - FC = amount of water left after drainage from gravity
  - PWP = point at which roots can no longer remove water from particle surfaces (~-1.5 MPa for crops)
  - WHC enhanced by clay and OM (large surf. area : vol.)
- Soil Water Potential (Ψ; bars or MPa)
  - Index of plant available water

$$-\Psi_{soil} = \Psi_{grav} + \Psi_{osmotic} + \Psi_{matrix}$$

- Chemical properties → availability and cycling of nutrients
  - Redox potential
  - pH
  - OM content
  - Ion exchange Capacity

- Redox potential
  - Electrical potential of a system due to tendency of substances in the system to gain or lose electrons
- pH
  - Negative log of H<sup>+</sup> ion activity in solution (0-14)
  - pH declines (more acidic) as H<sup>+</sup> increases
  - Strongly affects nutrient availability via CEC, and solubility of phosphate and micronutrients
- Organic content
  - Important for WHC, structure, BD, nutrient retention, soil formation and development, etc.

- Cation exchange capacity (CEC)
  - Capacity of a soil to hold exchangeable cations (+ ions)
  - Driven by negatively charged sites on minerals and OM
  - Exchange occurs when a loosely held cation exchanges with one in solution
  - $AI^{3+} > H^+ > Ca^{2+} > Mg^{2+} > K^+ \approx NH_4^+ > Na^+$ 
    - Can be altered by large quantities of a weaker cation
  - Base saturation is % of total exchangeable cation pool accounted for by base cations (any cations but Al<sup>3+</sup> or H<sup>+</sup>)
  - Buffering capacity to keep soils from becoming acidic

- Anion exchange capacity (AEC)
  - Capacity of a soil to hold exchangeable anions (- ions)
  - Common in highly weathered tropical soils
    - Fe and AI oxides have slight positive charges in acidic soils
  - $-PO_4^{3-} > SO_4^{3-} > CI^- > NO_3^{--}$ 
    - Can be altered by large quantities of a weaker anions
    - Results in leaching of nitrate (NO<sub>3</sub><sup>-</sup>)

## Soil biological properties

- Biological properties  $\rightarrow$  availability and cycling of nutrients
  - Soil organisms
    - Roots
    - Microflora (bacteria, archaea, fungi, actinomycetes)
    - Microfauna (nematodes, protozoa)
    - Macrofauna (earthworms, rodents)
  - Microbially mediated transformations (C, N, S, P, etc.)
  - Rhizosphere processes
  - Mycorrhizal symbioses
  - Soil-borne pathogens